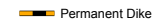


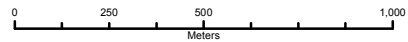


 **City of Brandon**
2011 Flood Risk Map

1:20,000

Legend

-  Permanent Dike
-  Temporary Dike
-  100 Year Flood Area (360.15m / 1181.6 ft at 1st Street)



City of Brandon March 15, 2011

